# Statewide Crime Profile



Ann Morrison Park, Boise Submitted by Michelle Clifford

## Facts At A Glance

Group "A" Offenses	♦ 88,269 total Group "A" offenses reported.
	♦ 0.54% increase from 2017 Group "A" offenses.
Crime Rate	<ul> <li>5,028.82 per 100,000 inhabitants based on Group "A" Offenses.</li> <li>1,070/ decrease from 2017 NURDS or not rate.</li> </ul>
	♦ 1.87% decrease from 2017 NIBRS crime rate.
	<ul> <li>1,738.60 per 100,000 inhabitants based on Part 1 offenses.</li> <li>(utilized for comparison purposes with non-NIBRS states).</li> </ul>
Violent Crime	♦ 4,131 total violent crime offenses reported.
	♦ 1.95% increase from 2017 violent crime offenses.
	<ul> <li>0.80% decrease from 2017 aggravated assault offenses, which accounts for 72.43% of the violent crime.</li> </ul>
Crime Against Persons	<ul> <li>18,806 total crime against persons reported.</li> </ul>
	♦ 3.57% increase from 2017 crime against persons
	<ul> <li>1.17% increase from 2017 simple assault offenses, which accounts for 63.71% of the crime against persons.</li> </ul>
Officers Assaulted	<ul> <li>No law enforcement officers killed in the line of duty.</li> </ul>
	♦ 400 total reported officers assaulted.
	♦ 5.88% decrease from 2017 assault on law enforcement officers.
Hate Crime	<ul> <li>26 total hate crimes reported.</li> </ul>
	♦ 49.02% decrease from 2017 hate crimes.
Crimes Against Society	<ul> <li>28,141 total crimes against society reported.</li> </ul>
	♦ 10.59% increase from 2017 crimes against society.
	<ul> <li>9.59% increase from 2017 drug/narcotic violations offenses, which accounts for 49.40% of the crimes against society.</li> </ul>
Property Crime	<ul> <li>41,322 total crimes against property reported.</li> </ul>
SF 7	♦ 6.49% decrease from 2017 crimes against property.
	<ul> <li>7.19% decrease from 2017 larceny/theft offenses, which accounts for 46.98% of the crimes against property.</li> </ul>

### **Crime Clock**



Crime Against Persons Every 27.9 minutes

> Murder Every 11.8 days

Rape Every 13.2 hours

Non-consensual Sex Offenses (excluding Rape) Every 6.9 hours

> Aggravated Assault Every 2.9 hours

Simple Assault Every 43.9 minutes

Intimidation Every 5.7 hours

Kidnapping/Abduction Every 1.7 days

Consensual Sex Offenses Every 3.1 days

Human Trafficking, Commercial Sex Acts

Human Trafficking, Involuntary Servitude Crime Against Society Every 18.7 minutes

Drug/Narcotic Offenses Every 37.8 minutes

Drug Equipment Offenses Every 40.4 minutes

Gambling Offenses

Pornography Offenses Every 1.5 days

Prostitution Offenses Every 11.1 days

Weapons Law Violation Every 9.2 hours

> Animal Cruelty Every 1.2 months

Crime Against Property Every 12.7 minutes

> **Robbery** Every 1.8 days

Burglary/B&E Every 1.7 hours

Larceny/Theft Every 27.1 minutes

Motor Vehicle Theft Every 4.4 hours

> Arson Every 2.2 days

Destruction of Property Every 1.2 hours

Counterfeiting/Forgery Every 8.4 hours

> Fraud Offenses Every 1.7 hours

Embezzlement Every 1.7 days

Extortion/Blackmail Every 5.3 days

Bribery

Stolen Property Every 16.1 hours

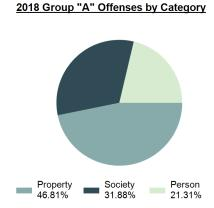
The crime clock should be viewed with care. Being the most aggregate representation of th UCR data, it is designed to convey the annual reported crime experience by showing the relative frequency of occurrence of the Group "A" offenses. This mode of display should not be taken to imply a regularity in the commission of the offenses, rather, it represents the annual ratio of crime to fixed time intervals.

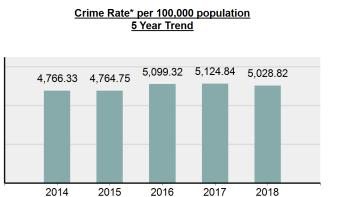
### **Group A Crime**

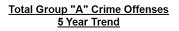
The term Group "A" offenses is utilized under the National Incident Based Reporting System (NIBRS) program guidelines to identify reportable offenses committed within a crime incident. An "incident" is defined as one or more offenses committed at the same time and place by the same offender, or group of offenders that are aware of, and consent to, or assist in the commission of the crime(s). Within a single incident, up to ten distinct crime offenses are reportable.

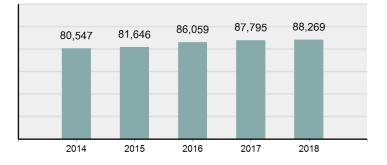
State statutes must be very specific in defining crimes so that persons facing prosecution will know the exact charges being placed against them. For reporting purposes, crime classifications are generically defined to provide a common denominator for which crime data can be uniformly measured by local, state, and federal law enforcement agencies. Therefore, nonconforming offenses outlined under Idaho state statutes should be reported according to the NIBRS definitions.

Group "A" Offens	es
Offenses Reported	88,269
Changes from 2017	0.54%
Rate per 100,000*	5,028.82









\*Population Base: 1,755,263

#### 

Offense	Reported in 2018	Reported in 2017	Percent Change	Offenses Cleared	Percent Cleared	Percent Of Category	Rate Per 100,000*
Murder	31	38	-18.42%	22	70.97%	0.16%	1.77
Negligent Manslaughter	6	9	-33.33%	4	66.67%	0.03%	0.34
Non-consensual Sex Offenses:	Ì						
Rape	665	568	17.08%	254	38.20%	3.54%	37.89
Sodomy	123	98	25.51%	51	41.46%	0.65%	7.01
Sexual Assault w/Obj	117	106	10.38%	58	49.57%	0.62%	6.67
Fondling	1,022	905	12.93%	407	39.82%	5.43%	58.22
Aggravated Assault	2,992	3,016	-0.80%	2,094	69.99%	15.91%	170.46
Simple Assault	11,981	11,842	1.17%	8,158	68.09%	63.71%	682.58
Intimidation	1,534	1,275	20.31%	650	42.37%	8.16%	87.39
Kidnapping	216	185	16.76%	131	60.65%	1.15%	12.31
Consensual Sex Offenses:							
Incest	9	15	-40.00%	2	22.22%	0.05%	0.51
Statutory Rape	110	101	8.91%	57	51.82%	0.58%	6.27
Human Trafficking, Commercial Sex Acts	0	0	0.00%	0	0.00%	0.00%	0.00
Human Trafficking, Involuntary Servitude	0	0	0.00%	0	0.00%	0.00%	0.00
Crimes Against Persons Total	18,806	18,158	3.57%	11,888	63.21%	21.31%	1,071.41
Robbery	203	226	-10.18%	97	47.78%	0.49%	11.57
Burglary/Breaking and Entering	5,033	5,755	-12.55%	891	17.70%	12.18%	286.74
Larceny/Theft Offenses	19,413	20,918	-7.19%	4,883	25.15%	46.98%	1,105.99
Motor Vehicle Theft	2,013	2,213	-9.04%	388	19.27%	4.87%	114.68
Arson	167	180	-7.22%	52	31.14%	0.40%	9.51
Destruction Of Property	7,503	8,444	-11.14%	1,673	22.30%	18.16%	427.46
Counterfeiting/Forgery	1,037	988	4.96%	212	20.44%	2.51%	59.08
Fraud Offenses	5,121	4,729	8.29%	657	12.83%	12.39%	291.75
Embezzlement	218	152	43.42%	82	37.61%	0.53%	12.42
Extortion/Blackmail	69	42	64.29%	4	5.80%	0.17%	3.93
Bribery	0	3	-100.00%	0	0.00%	0.00%	0.00
Stolen Property Offenses	545	541	0.74%	362	66.42%	1.32%	31.05
Crimes Against Property Total	41,322	44,191	-6.49%	9,301	22.51%	46.81%	2,354.18
Drug/Narcotic Violations	13,901	12,684	9.59%	12,022	86.48%	49.40%	791.96
Drug Equipment Violations	13,006	11,564	12.47%	11,500	88.42%	46.22%	740.97
Gambling Offenses	0	1	-100.00%	0	0.00%	0.00%	0.00
Pornography/Obscene Material	237	241	-1.66%	89	37.55%	0.84%	13.50
Prostitution Offenses	33	41	-19.51%	18	54.55%	0.12%	1.88
Weapons Law Violations	954	913	4.49%	634	66.46%	3.39%	54.35
Animal Cruelty	10	2	400.00%	3	30.00%	0.04%	0.57
Crimes Against Society Total	28,141	25,446	10.59%	24,266	86.23%	31.88%	1,603.24
Total Group "A" Offenses	88,269	87,795	0.54%	45,455	51.50%		5,028.82

#### 

Air/Bus/Train Terminal         0         0         1         0         0         1           Bank/Savings         0         0         0         0         0         0         1           Bar/Nightclub         0         0         2         0         0         4         1           Construction Site         0         0         2         0         0         1         1           Construction Site         0         0         0         0         0         0         1         1           Convenience Store         0         0         0         0         0         1         7         1           Dipartstroin/Discount Store         0         1         1         0         2 <th>0 2 108 7 37 4 20 17 43 74 23 10 494 48 69 18 18 1 9 4 2</th> <th>4 428 13 129 16 79 81 164 193 119 61 996 192 263 25 0 0 272</th>	0 2 108 7 37 4 20 17 43 74 23 10 494 48 69 18 18 1 9 4 2	4 428 13 129 16 79 81 164 193 119 61 996 192 263 25 0 0 272
Bar/Nightcub         0         0         2         0         0         4           Church/Synagogue         0         0         2         1         0         5           Commercial/Office Building         0         0         4         1         1         7           Construction Site         0         0         0         2         0         0         1           Convenience Store         0         0         0         0         0         0         1           Drug Store/Doctor's Office/Hospital         0         1         6         0         1         7           Field/Woods         1         0         20         5         2         29         1           Government/Public Building         0         0         0         0         1         7           Grocery/Supermarket         0         0         0         0         1         7         10           Jail/Prison         0         0         1         0         32         10         7         10           Liquor Store         0         0         0         1         0         0         0         1           Re	108 7 37 4 20 17 43 74 23 10 494 48 69 18 1 1 94 2	428 13 129 16 79 81 164 193 119 61 996 192 263 25 0
Church/Synagogue         0         2         1         0         5           Commercial/Office Building         0         0         4         1         1         7           Construction Site         0         0         2         0         0         1           Construction Site         0         0         0         0         0         2           Department/Discount Store         0         1         2         0         0         1           Drug Store/Doctor's Office/Hospital         0         1         6         0         1         7           Field/Woods         1         0         20         5         2         29         29           Government/Public Building         0         0         0         0         1         7         7           Grocery/Supermarket         10         3         27         5         6         32         2           Hote/Motel/Etc.         1         0         32         10         7         10         2           Jail/Prison         0         0         1         6         3         7         1           Liqour Store         0         0	7 37 4 20 17 43 74 23 10 494 48 69 18 18 1 94 2	13 129 16 79 81 164 193 119 61 996 192 263 25 0
Commercial/Office Building         0         0         4         1         1         7           Construction Site         0         0         2         0         0         1           Convenience Store         0         1         2         0         0         1           Department/Discont Store         0         1         2         0         0         1           Drug Store/Doctor's Office/Hospital         0         1         6         0         1         7           FieldWoods         1         0         20         5         2         29         20           Government/Public Building         0         0         0         0         0         1         7           Gracery/Supermarket         0         0         0         0         0         1         1           Highway/Street         10         3         27         5         6         32         1           Liquer Store         0         0         1         6         3         7         10           Lake/Waterway/Beach         1         0         2         0         0         0         0           Liquor Store	37 4 20 17 43 74 23 10 494 48 69 18 18 1 1 94 2	129 16 79 81 164 193 119 61 996 192 263 25 0
Construction Site         0         0         2         0         0         1           Convenience Store         0         0         0         0         0         0         2           Department/Discount Store         0         1         2         0         0         1           Drug Store/Doctor's Office/Hospital         0         1         6         0         1         7           Field/Woods         1         0         20         5         2         28           Government/Public Building         0         0         0         0         1         7           Grocery/Supermarket         10         3         27         5         6         32           Hotel/Motel/Etc.         1         0         32         10         7         10           Jai/Prison         0         0         1         6         3         7           Lake/Waterway/Beach         1         0         2         0         0         6           Liquor Store         0         0         1         0         0         0         0           Restaluant         0         0         1         0         0 <td>4 20 17 43 74 23 10 494 48 69 18 18 1 94 2</td> <td>16 79 81 164 193 119 61 996 192 263 25 0</td>	4 20 17 43 74 23 10 494 48 69 18 18 1 94 2	16 79 81 164 193 119 61 996 192 263 25 0
Convenience Store         0         0         0         0         2           Department/Discount Store         0         1         2         0         0         1           Drug Store/Doctor's Office/Hospital         0         1         6         0         1         7           Field/Woods         1         0         20         5         2         29           Government/Public Building         0         0         6         0         1         7           Grocery/Supermarket         0         0         0         0         0         1         7           Hote/Motel/Etc.         1         0         32         10         7         10           Jai/Prison         0         0         1         6         3         7           Lake/Waterway/Beach         1         0         2         0         0         1           Liquor Store         0         0         15         0         0         4           Restal Storage Facility         0         0         1         8         2         765           Restaurant         0         0         1         0         0         1	20 17 43 74 23 10 494 48 69 18 18 1 94 2	79 81 164 193 119 61 996 192 263 25 0
Department/Discount Store         0         1         2         0         0         1           Drug Store/Doctor's Office/Hospital         0         1         6         0         1         7           Field/Woods         1         0         20         5         2         29           Government/Public Building         0         0         6         0         1         7           Grocery/Supermarket         0         0         0         0         0         1         7           Highway/Street         10         3         27         5         6         32           Hotel/Motel/Etc.         1         0         32         10         7         10           Jail/Prison         0         0         1         6         3         7         1           Lake/Waterway/Beach         1         0         2         0         0         5           Liquor Store         0         0         1         0         0         0         0           Parking Lot/Garage         0         0         1         1         0         0         0           Restaurant         0         0         2	17 43 74 23 10 494 48 69 18 1 1 94 2	81 164 193 119 61 996 192 263 25 0
Drug Store/Doctor's Office/Hospital         0         1         6         0         1         7           Field/Woods         1         0         20         5         2         29           Government/Public Building         0         0         6         0         1         7           Grocery/Supermarket         0         0         0         0         0         1         7           Hote//Mote//Etc.         11         0         32         10         7         10         1           Jai/Prison         0         0         1         6         33         7         10           Lake/Waterway/Beach         1         0         2         0         0         5         1           Liquor Store         0         0         0         0         0         0         1           Parking Lot/Garage         0         0         1         0         0         0         1           Restaurant         0         0         1         490         86         82         765           Restaurant         0         0         1         3         10         60         1         8	43 74 23 10 494 48 69 18 1 1 94 2	164 193 119 61 996 192 263 25 0
Field/Woods         1         0         20         5         2         29           Government/Public Building         0         0         6         0         1         7           Grocery/Supermarket         0         0         0         0         0         1         7           Highway/Street         10         3         27         5         6         32           Hotel/Motel/Etc.         1         0         32         10         7         10           Jail/Prison         0         0         1         6         3         7           Lake/Waterway/Beach         1         0         2         0         0         5           Liquor Store         0         0         0         0         0         0         0           Parking Lot/Garage         0         0         1         0         0         0         0           Restaurant         0         0         1         490         86         82         765           Restaurant         0         0         13         3         10         60           School/College         0         0         3         1	74 23 10 494 48 69 18 1 1 94 2	193 119 61 996 192 263 25 0
Government/Public Building         0         0         6         0         1         7           Grocery/Supermarket         0         0         0         0         0         1         1           Highway/Street         10         3         27         5         6         32           Hotel/Motel/Etc.         1         0         32         10         7         10           Jail/Prison         0         0         1         6         3         7         1           Lake/Waterway/Beach         11         0         2         0         0         5         1           Liquor Store         0         0         0         15         0         0         4           Rental Storage Facility         0         0         1         0         0         0         1           Restaurant         0         0         13         3         10         60           School/College         0         0         13         3         10         60           Service/Gas Station         0         0         3         1         0         6           Other/Unknown         0         0         3	23 10 494 48 69 18 1 94 2	119 61 996 192 263 25 0
Grocery/Supermarket         0         0         0         0         0         1           Highway/Street         10         3         27         5         6         32           Hotel/Motel/Etc.         1         0         32         10         7         10           Jail/Prison         0         0         1         6         3         7           Lake/Waterway/Beach         1         0         2         0         0         5           Liquor Store         0         0         0         15         0         0         0           Parking Lot/Garage         0         0         1         0         0         0         0           Residence/Home         18         1         490         86         82         765           Restaurant         0         0         13         3         10         60           School/College         0         0         13         3         10         60           Service/Gas Station         0         0         2         0         0         2         43           Abandoned/Condemned Structure         0         0         0         0	10 494 48 69 18 1 94 2	61 996 192 263 25 0
Highway/Street         10         3         27         5         6         32           Hotel/Motel/Etc.         1         0         32         10         7         10           Jail/Prison         0         0         1         6         3         7           Lake/Waterway/Beach         1         0         2         0         0         5           Liquor Store         0         0         0         0         0         0         0           Parking Lot/Garage         0         0         15         0         0         0           Rental Storage Facility         0         0         1         0         0         0         0           Residence/Home         18         1         490         86         82         765           Restaurant         0         0         13         3         10         60           School/College         0         0         2         0         0         2           Specialty Store         0         0         2         3         2         43           Abandoned/Condemned Structure         0         0         0         0         0 <t< td=""><td>494 48 69 18 1 94 2</td><td>996 192 263 25 0</td></t<>	494 48 69 18 1 94 2	996 192 263 25 0
Hote//Motel/Etc.         1         0         32         10         7         10           Jail/Prison         0         0         1         6         3         7           Lake/Waterway/Beach         1         0         2         0         0         5           Liquor Store         0         0         0         0         0         0         0           Parking Lot/Garage         0         0         0         1         0         0         4           Rental Storage Facility         0         0         1         0         0         0         0           Residence/Home         18         1         490         86         82         765           Restaurant         0         0         13         3         10         60           School/College         0         0         2         0         0         2           Specialty Store         0         0         3         1         0         6           Other/Unknown         0         0         25         3         2         43           Abandoned/Condemned Structure         0         0         0         0         0<	48 69 18 1 94 2	192 263 25 0
Jail/Prison         0         0         1         6         3         7           Lake/Waterway/Beach         1         0         2         0         0         5           Liquor Store         0	69 18 1 94 2	263 25 0
Lake/Waterway/Beach         1         0         2         0         0         5           Liquor Store         0 <td< td=""><td>18 1 94 2</td><td>25 0</td></td<>	18 1 94 2	25 0
Liquor Store         0         1         0 <t< td=""><td>1 94 2</td><td>0</td></t<>	1 94 2	0
Parking Lot/Garage         0         0         15         0         0         4           Rental Storage Facility         0         0         1         0	94 2	-
Parking Lot/Garage         0         0         15         0         0         4           Rental Storage Facility         0         0         1         0	2	272
Residence/Home         18         1         490         86         82         765           Restaurant         0         0         2         0         1         8           School/College         0         0         13         3         10         60           Service/Gas Station         0         0         2         0         0         2           Specialty Store         0         0         3         1         0         66           Other/Unknown         0         0         25         3         2         43           Abandoned/Condemned Structure         0         0         0         0         0         0           Arena/Stadium/Fairgrounds         0         0         0         0         0         0         0		
Residence/Home         18         1         490         86         82         765           Restaurant         0         0         2         0         1         8           School/College         0         0         13         3         10         60           Service/Gas Station         0         0         2         0         0         2           Specialty Store         0         0         3         1         0         66           Other/Unknown         0         0         25         3         2         43           Abandoned/Condemned Structure         0         0         0         0         0         0           Arena/Stadium/Fairgrounds         0         0         0         0         0         0         0		19
Restaurant         0         0         2         0         1         8           School/College         0         0         13         3         10         60           Service/Gas Station         0         0         2         0         0         2           Specialty Store         0         0         3         1         0         66           Other/Unknown         0         0         3         1         0         66           Abandoned/Condemned Structure         0         0         0         1         0         6           Amusement Park         0         0         0         0         0         0         0         0           Arena/Stadium/Fairgrounds         0         0         0         0         0         0         0         0	1,739	7,753
School/College         0         0         13         3         10         60           Service/Gas Station         0         0         2         0         0         2           Specialty Store         0         0         3         1         0         6           Other/Unknown         0         0         25         3         2         43           Abandoned/Condemned Structure         0         0         0         0         1         0           Amusement Park         0         0         0         0         0         0         0           Arena/Stadium/Fairgrounds         0         0         0         0         0         0         0	26	149
Service/Gas Station         0         0         2         0         0         2           Specialty Store         0         0         3         1         0         6           Other/Unknown         0         0         25         3         2         43           Abandoned/Condemned Structure         0         0         0         0         1         0           Amusement Park         0         0         0         0         0         0         0           Arena/Stadium/Fairgrounds         0         0         0         0         0         0         0	61	549
Specialty Store         0         0         3         1         0         6           Other/Unknown         0         0         25         3         2         43           Abandoned/Condemned Structure         0         0         0         0         1         0           Amusement Park         0         <	25	49
Other/Unknown         0         0         25         3         2         43           Abandoned/Condemned Structure         0         0         0         0         1         0           Amusement Park         0         0         0         0         0         0         0         0           Arena/Stadium/Fairgrounds         0	19	45
Abandoned/Condemned Structure         0         0         0         0         1         0           Amusement Park         0	26	173
Amusement Park         0	0	1
Arena/Stadium/Fairgrounds 0 0 0 0 0 0 0	0	3
	1	4
	0	0
Auto Dealership New/Used 0 0 0 0 0 0 0	0	1
Camp/Campground         0         0         1         0         0         0	4	20
Daycare Facility         0         0         0         0         0         1	0	5
Dock/Wharf/Freight/Modal Terminal         0	0	1
Farm Facility         0         <	0	4
Gambling Facility/Casino/Race Track         0	1	0
Industrial Site 0 0 0 0 0 0 1	1	2
Park/Playground         0         0         0         5         0         0         5	9	19
Rest Area         0	0	0
Rest Real         0	0	57
School–College/University         0 <td>8</td> <td>84</td>	8	84
School-Elementary/Secondary         0         0         0         1         2         0         0           Shelter-Mission/Homeless         0         0         0         0         0         0         0         0	0	04
	0	
		1
	1	2
Community Center         0         0         0         0         1           Cyberspace         0 <td>0</td> <td>1</td>	0	1
Cyberspace         0         0         0         0         0           Total         31         6         665         123         117         1,022	0	0 11,981

#### 

Location	Intimidation	Kidnapping	Incest	Statutory Rape	Human Trafficking, Commercial Sex Acts	Human Trafficking, Involuntary Servitude	Robbery	Burglary/ Breaking and Entering
Air/Bus/Train Terminal	8	0	0	0	0	0	0	5
Bank/Savings	2	0	0	0	0	0	10	7
Bar/Nightclub	13	0	0	0	0	0	8	20
Church/Synagogue	2	0	0	0	0	0	2	45
Commercial/Office Building	41	0	0	0	0	0	2	212
Construction Site	0	0	0	0	0	0	1	142
Convenience Store	17	2	0	0	0	0	12	49
Department/Discount Store	17	0	0	1	0	0	4	130
Drug Store/Doctor's Office/Hospital	20	0	0	0	0	0	4	29
Field/Woods	13	6	0	3	0	0	9	16
Government/Public Building	30	1	0	0	0	0	1	35
Grocery/Supermarket	15	2	0	0	0	0	2	63
Highway/Street	117	25	0	5	0	0	38	73
Hotel/Motel/Etc.	9	4	0	6	0	0	7	75
Jail/Prison	43	1	0	0	0	0	0	2
Lake/Waterway/Beach	3	1	0	0	0	0	0	2
Liquor Store	0	0	0	0	0	0	0	7
Parking Lot/Garage	33	4	0	5	0	0	15	174
Rental Storage Facility	0	1	0	0	0	0	2	382
Residence/Home	860	146	9	74	0	0	62	3,068
Restaurant	30	1	0	0	0	0	10	82
School/College	126	5	0	2	0	0	1	45
Service/Gas Station	14	2	0	1	0	0	7	16
Specialty Store	9	1	0	0	0	0	3	200
Other/Unknown	76	11	0	12	0	0	3	113
Abandoned/Condemned Structure	0	0	0	0	0	0	0	2
Amusement Park	0	0	0	0	0	0	0	0
Arena/Stadium/Fairgrounds	0	0	0	0	0	0	0	2
ATM Separate from Bank	0	0	0	0	0	0	0	0
Auto Dealership New/Used	0	0	0	0	0	0	0	6
Camp/Campground	1	0	0	0	0	0	· · · ·	1
Daycare Facility	1	0	0	0	0	0	0	1
Dock/Wharf/Freight/Modal Terminal	0	0	0	0	0	0	i	0
Farm Facility	1	0	0	0	0	0		13
Gambling Facility/Casino/Race Track	0	0	0	0	0	0	<u>.                                    </u>	0
Industrial Site	0	0	0	0	0	0	•	4
Park/Playground	2	2	0	1	0	0		1
Rest Area	0	0	0	0	0	0	i	0
School–College/University	9	0	0	0	0	0		1
School-Elementary/Secondary	13	1	0	0	0	0	i	8
Shelter–Mission/Homeless	0	0	0	0	0	0	·	0
Shopping Mall	0	0	0	0	0	0	<u> </u>	0
Tribal Lands	0	0	0	0	0	0	i	0
Community Center	0	0	0	0	0	0		2
Cyberspace	9	0	0	0	0	0		0
Total	1,534	216	9	110	0	0		5,033

#### 

	Larceny/Theft Offenses							
Location	Pocket Picking	Purse Snatching	Shoplifting	From Building	Coin Machine	Motor Vehicle	Vehicle Parts	Others
Air/Bus/Train Terminal	0	0	0	7	0	2	0	15
Bank/Savings	3	0	1	5	0	4	1	73
Bar/Nightclub	2	1	5	48	0	25	1	77
Church/Synagogue	0	1	0	9	0	13	4	28
Commercial/Office Building	4	0	23	163	0	133	19	258
Construction Site	3	0	8	11	0	46	4	234
Convenience Store	5	1	510	34	0	15	1	187
Department/Discount Store	7	2	2,105	104	0	50	4	250
Drug Store/Doctor's Office/Hospital	4	0	18	50	0	16	4	48
Field/Woods	3	2	11	1	0	68	6	228
Government/Public Building	8	0	6	44	0	23	3	86
Grocery/Supermarket	6	4	1,175	67	0	31	1	170
Highway/Street	5	0	39	7	0	304	34	366
Hotel/Motel/Etc.	3	0	10	78	0	60	9	111
Jail/Prison	1	0	0	4	0	0	0	4
Lake/Waterway/Beach	0	0	3	0	0	8	0	31
Liquor Store	0	0	57	3	0	0	0	1
Parking Lot/Garage	0	4	61	5	0	484	57	328
Rental Storage Facility	3	0	6	11	0	16	5	54
Residence/Home	72	6	227	1,036	1	2,657	200	3,823
Restaurant	5	1	22	88	0	43	6	126
School/College	5	3	24	161	0	53	6	199
Service/Gas Station	6	0	88	8	4	31	3	129
Specialty Store	7	2	448	88	2	73	23	241
Other/Unknown	18	3	24	50	3	107	23	318
Abandoned/Condemned Structure	0	0	0	0	0	0	0	0
Amusement Park	0	0	0	0	0	0	0	4
Arena/Stadium/Fairgrounds	0	0	0	0	0	0	0	3
ATM Separate from Bank	0	0	0	0	0	0	0	0
Auto Dealership New/Used	0	0	0	1	0	1	3	3
Camp/Campground	1	0	0	0	0	2	0	17
Daycare Facility	0	0	0	0	0	0	0	0
Dock/Wharf/Freight/Modal Terminal	0	0	0	0	0	0	0	1
Farm Facility	0	0	0	1	0	2	0	18
Gambling Facility/Casino/Race Track	0	0	0	0	0	1	0	6
Industrial Site	0	0	0	0	0	1	0	8
Park/Playground	1	0	0	0	0	3	0	14
Rest Area	0	0	0	0	0	0	0	1
School–College/University	0	0	0	0	0	2	0	26
School-Elementary/Secondary	0	0	6	7	0	2	0	44
Shelter-Mission/Homeless	0	0	0	1	0	0	0	0
Shopping Mall	0	1	4	2	0	0	0	0
Tribal Lands	0	0		0	0	0	0	1
Community Center	0	0	0	1	0	0	0	0
Cyberspace	0	0	0	0	0	0	0	0
Total	172	31	4,881	2,095	10	4,276	417	7,531

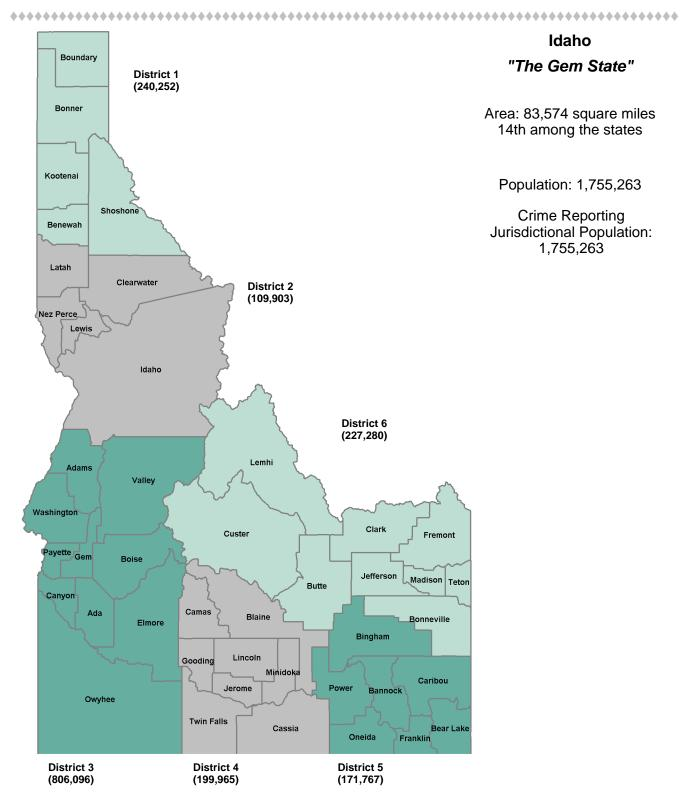
#### 

Location	Motor Vehicle Theft	Arson	Destruction of Property	Forgery	Fraud Offenses	Embezzlement	Extortion/ Blackmail	Bribery
Air/Bus/Train Terminal	2	0	10	0	1	1	0	0
Bank/Savings	2	0	24	214	454	13	0	0
Bar/Nightclub	16	3	69	14	24	1	0	0
Church/Synagogue	5	2	75	2	8	0	0	0
Commercial/Office Building	70	9	349	39	165	34	2	0
Construction Site	17	0	59	0	1	1	0	0
Convenience Store	12	1	44	135	218	23	1	0
Department/Discount Store	15	2	61	66	439	31	1	0
Drug Store/Doctor's Office/Hospital	3	0	63	17	55	3	0	0
Field/Woods	29	29	224	0	8	0	0	0
Government/Public Building	6	0	102	14	20	3	1	0
Grocery/Supermarket	9	1	48	48	183	5	0	0
Highway/Street	210	17	893	23	80	0	0	0
Hotel/Motel/Etc.	29	1	89	7	59	7	0	0
Jail/Prison	1	1	37	0	5	0	0	0
Lake/Waterway/Beach	2	2	27	0	0	0	0	0
Liquor Store	0	0	1	8	4	0	0	0
Parking Lot/Garage	196	5	552	7	26	0	0	0
Rental Storage Facility	7	1	58	2	7	1	0	0
Residence/Home	1,193	67	3,880	162	2,019	10	55	0
Restaurant	12	0	104	96	169	30	0	0
School/College	10	13	217	6	18	1	0	0
Service/Gas Station	10	0	39	46	123	4	0	0
Specialty Store	76	4	149	78	275	37	1	0
Other/Unknown	58	4	207	46	687	11	4	0
Abandoned/Condemned Structure	0	0	3	0	1	0	0	0
Amusement Park	0	0	0	0	0	0	0	0
Arena/Stadium/Fairgrounds	0	0	5	0	0	0	0	0
ATM Separate from Bank	0	0	0	0	1	0	0	0
Auto Dealership New/Used	15	0	0	0	1	0	0	0
Camp/Campground	1	0	8	0	2	0	0	0
Daycare Facility	0	0	0	0	1	0	0	0
Dock/Wharf/Freight/Modal Terminal	0	0	0	0	0	0	0	0
Farm Facility	2	1	7	1	0	0	0	
Gambling Facility/Casino/Race Track	2	0	2	2	1	0	0	0
Industrial Site	2	0	0	0	0		0	
Park/Playground	0	3	49	1	2		0	
Rest Area	1	0	0	0	0		0	
School–College/University	0	0	16	1	1	0	0	
School–Elementary/Secondary	0	1	29	1	0		0	
Shelter-Mission/Homeless	0	0	0	0	1	0	0	
Shopping Mall	0	0	1	0	2		0	
Tribal Lands	0	0	0	0	0		0	
Community Center	0	0	2	0	0	1	0	
Cyberspace	0	0	0	1	60		4	
Total	2,013	167	7,503	1,037	5,121	-		

#### 

Location	Stolen Property	Drug Violations	Gambling Offenses	Pornography Material	Prostitute Offenses	Weapons Law	Animal Cruelty	Total
Air/Bus/Train Terminal	1	27	0	0	0	26	0	111
Bank/Savings	3	20	0	0	0	2	0	845
Bar/Nightclub	5	92	0	0	0	12	0	978
Church/Synagogue	1	31	0	0	0	4	0	260
Commercial/Office Building	11	185	0	3	1	13	0	1,915
Construction Site	2	24	0	0	0	1	0	577
Convenience Store	12	388	0	0	0	11	1	1,780
Department/Discount Store	17	442	0	3	0	13	0	3,866
Drug Store/Doctor's Office/Hospital	1	109	0	0	0	0	0	666
Field/Woods	20	473	0	1	0	28	1	1,503
Government/Public Building	8	200	0	3	0	3	0	753
Grocery/Supermarket	8	314	0	0	0	6	0	2,230
Highway/Street	202	15,632	0	2	6	292	2	19,945
Hotel/Motel/Etc.	22	579	0	3	11	20	0	1,499
Jail/Prison	2	168	0	0	0	2	0	620
Lake/Waterway/Beach	3	90	0	0	0	0	0	223
Liquor Store	0	6	0	0	0	0	0	88
Parking Lot/Garage	31	1,262	0	0	1	22	0	3,657
Rental Storage Facility	3	37	0	0	0	2	0	620
Residence/Home	136	4,938	0	162	11	295	4	36,107
Restaurant	6	240	0	1	0	7	0	1,265
School/College	4	637	0	22	0	138	0	2,392
Service/Gas Station	7	279	0	0	2	4	0	901
Specialty Store	26	169	0	2	0	10	0	1,998
Other/Unknown	7	373	0	29	1	8	2	2,470
Abandoned/Condemned Structure	0	0,0	0	0	0	0	0	8
Amusement Park	0	0	0	0	0	0	0	7
Arena/Stadium/Fairgrounds	0	4	0	0	0	0	0	19
ATM Separate from Bank	0	0	0	0	0	0	0	1
Auto Dealership New/Used	0	0	0	0	0	1	0	32
Camp/Campground	1	13	0	0	0	2	0	74
Daycare Facility	0	0	0	0	0	0	0	9
Dock/Wharf/Freight/Modal Terminal	0	0	0	0	0	0	0	2
Farm Facility	0	0	0	0	0	1	0	51
Gambling Facility/Casino/Race Track	0	18	0	0	0	0	0	
Industrial Site	2	0	0	0	0	0	0	33 21
	0							
Park/Playground		43	0	0	0	1	0	161
Rest Area	0	1	0	0	0	0	0	3
School–College/University	2	43	0	1	0	1	0	160
School–Elementary/Secondary	1	61	0	4	0	28	0	308
Shelter-Mission/Homeless	0	0	0	0	0	0	0	2
Shopping Mall	0	7	0	0	0	1	0	19
Tribal Lands	1	2	0	0	0	0	0	7
Community Center	0	0	0	0	0	0	0	8
Cyberspace	0	0	0	1	0	0	0	75
Total	545	26,907	0	237	33	954	10	88,269

# Idaho Uniform Crime Reporting Districts

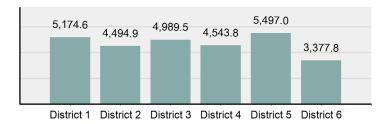


Districts are defined to be consistent with the reporting jurisdictions of the Idaho State Police and the Department of Transportation.

Offense	District I	District II	District III	District IV	District V	District VI	ISP
Murder	7	1	9	4	2	3	5
Negligent Manslaughter	1	1	4	0	0	0	0
Rape	91	28	340	83	41	79	3
Sodomy	17	4	82	9	7	4	0
Sexual Assault w/Obj	13	1	81	5	11	6	0
Fondling	152	48	449	148	106	103	16
Aggravated Assault	385	106	1,420	419	321	314	27
Simple Assault	1,836	662	5,367	1,468	1,554	1,072	22
Intimidation	150	28	757	235	160	195	9
Kidnapping	22	11	98	33	10	39	3
Incest	2	5	0	2	0	0	0
Statutory Rape	17	17	37	17	10	12	0
Human Trafficking, Commercial Sex Acts	0	0	0	0	0	0	0
Human Trafficking, Involuntary Servitude	0	0	0	0	0	0	0
Robbery	31	7	114	17	18	16	0
Burglary/Breaking and Entering	716	329	2,219	577	650	539	3
Larceny/Theft Offenses	2,833	1,424	9,456	1,912	2,337	1,444	7
Motor Vehicle Theft	274	108	1,018	200	240	170	3
Arson	24	4	98	21	10	10	0
Destruction Of Property	1,011	501	3,295	943	790	958	5
Counterfeiting/Forgery	133	36	546	55	154	109	4
Fraud Offenses	341	228	2,876	520	755	400	1
Embezzlement	26	7	124	17	41	3	0
Extortion/Blackmail	2	1	46	6	7	7	0
Bribery	0	0	0	0	0	0	0
Stolen Property Offenses	88	21	281	56	37	37	25
Drug/Narcotic Violations	2,067	662	5,526	1,384	1,089	1,017	2,156
Drug Equipment Violations	2,055	642	5,387	819	914	1,029	2,160
Gambling Offenses	0	0	0	0	0	0	0
Pornography/Obscene Material	30	11	112	14	41	28	1
Prostitution Offenses	2	1	21	6	0	3	0
Weapons Law Violations	105	46	453	114	135	79	22
Animal Cruelty	1	0	4	2	2	1	0
Total	12,432	4,940	40,220	9,086	9,442	7,677	4,472

### **Offenses by District**

#### 2018 Idaho District Group "A" Crime Rate\* per 100,000 population



\* Rate calculated on population of crime reporting jurisdictions within each district.

State:	Rate:
District of Columbia	1,004.9
Alaska	829.0
New Mexico	783.5
Tennessee	651.5
Louisiana	557.0
Nevada	555.9
Arkansas	554.9
Missouri	530.3
Alabama	524.2
Arizona	508.0
South Carolina	506.2
Maryland	500.2
Oklahoma	456.2
Delaware	453.4
Michigan	450.0
California	449.3
Texas	438.9
Illinois	438.8
South Dakota	433.6
Kansas	413.0
Florida	408.0
Indiana	399.0
Montana	399.0
Colorado	368.1
North Carolina	363.7
Massachusetts	358.0
Georgia New York	357.2 356.7
	350.7
West Virginia Wisconsin	319.9
	313.3
Pennsylvania	
Nebraska	305.9
Washington	304.5
Ohio	297.5
lowa	293.4
Mississippi	285.7
Oregon	281.8
North Dakota	281.3
Hawaii	250.6
Utah	238.9
Minnesota	238.3
Wyoming	237.5
Rhode Island	232.2
New Jersey	228.8
Connecticut	228.0
Idaho	226.4
Kentucky	225.8
Virginia	208.2
New Hampshire	198.7
Vermont	165.8
Maine	121.0

#### 2017 Violent Crime Rate per 100,000 population State Ranking By Region

829.0

783.5

555.9

508.0

449.3

377.1

368.1

304.5

281.8

250.6

238.9

237.5

226.4

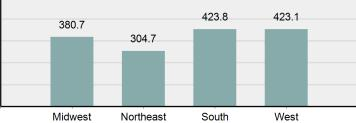
530.3

South Region:	Rate:	West Regior	n: Rate:
District of Columbia	1,004.9	Alaska	829
Tennessee	651.5	New Mexico	783
Louisiana	557.0	Nevada	555
Arkansas	554.9	Arizona	508
Alabama	524.2	California	449
South Carolina	506.2	Montana	377
Maryland	500.2	Colorado	368
Oklahoma	456.2	Washington	304
Delaware	453.4	-	281
Texas	438.9	Oregon	
Florida	408.0	Hawaii	250
North Carolina	363.7	Utah	238
Georgia	357.2	Wyoming	237
West Virginia	350.7	Idaho	226
Mississippi	285.7		
Kentucky	225.8		
Virginia	208.2		
Northeast Region:	Rate:	Midwest Reg	gion: Rate:
Massachusetts	358.0	Missouri	530
New York	356.7	Michigan	450
Pennsylvania	313.3	Illinois	438
Rhode Island	232.2	South Dakota	433
New Jersey	228.8	Kansas	413
Connecticut	228.0	Indiana	399
New Hampshire	198.7	Wisconsin	319
Vermont	165.8	Nebraska	305
Maine	121.0	Ohio	297
		Iowa	293
		North Dakota	281
		Minnesota	238
		Source: Crime	e in the U.S 201
2017 U.S. Violer	nt Crime Rate by Re	egion per 100,00	0 population
380.7		423.8	423.1
300.7	304.7		

Michigan	450.0
Illinois	438.8
South Dakota	433.6
Kansas	413.0
Indiana	399.0
Wisconsin	319.9
Nebraska	305.9
Ohio	297.5
Iowa	293.4
North Dakota	281.3
Minnesota	238.3

#### .S. - 2017

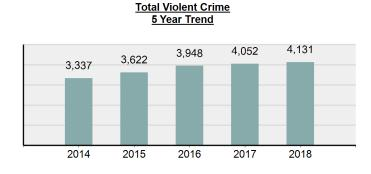
#### tion



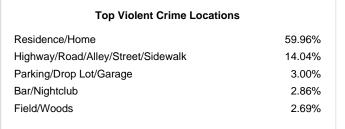
#### 

#### Violent Crime

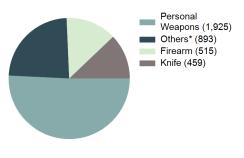
Violent Crime		
4,131		
1.95%		
235.37		
1,704		



Relationship of Victim to Offender(s)	
Other Relation	27.70%
Stranger/Unknown	27.08%
Intimate Partner	20.85%
Family Violence	6.83%
Violence Against Children	4.73%

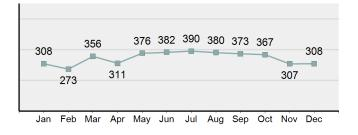






\*Others: Blunt Object, Motor Vehicle, Poison, Explosives, Fire/Incendiary Device, Drugs/Narcotics/Sleeping Pills, Asphyxiation, Others, Unknown





Victim Types\*\*



Violent Crime Category Distribution

Category	<b>Distribution</b>
Aggravated Assault	72.43%
Rape	16.10%
Robbery	4.91%
Sodomy	2.98%
Sexual Assault with an Object	2.83%
Murder and Nonnegligent Manslaughter	0.75%

\*Population Base: 1,755,263 \*\*Does not include 33 victims whose gender or age is unknown.